UNIVERSITY OF CAMBRIDGE INTERNATIONAL EXAMINATIONS
International General Certificate of Secondary Education
General Certificate of Education Ordinary Level

ENVIRONMENTAL MANAGEMENT

0680/04 5014/02

Alternative to Coursework

May/June 2005

1 hour 30 minutes

Candidates answer on the Question Paper. Additional Materials: Ruler (cm/mm)

READ THESE INSTRUCTIONS FIRST

Write your Centre number, candidate number and name in the spaces provided at the top of this page. Write in dark blue or black pen on both sides of the paper.

You may use a soft pencil for any diagrams, graphs or rough working.

Do not use staples, paper clips, highlighters, glue or correction fluid.

Answer all questions.

Study the appropriate Source materials before you start to write your answers.

Credit will be given for appropriate selection and use of data in your answers and for relevant interpretation of these data. Suggestions for data sources are given in some questions.

You may use the source data to draw diagrams and graphs or to do calculations to illustrate your answers. At the end of the examination, fasten all your work securely together.

The number of marks is given in brackets [] at the end of each question or part question.

For Examiner's Use

If you have been given a label, look at the details. If any details are incorrect or missing, please fill in your correct details in the space given at the top of this page.

Stick your personal label here, if provided.

This document consists of **13** printed pages and **3** blank pages.

SPA (DR) S78130/5 © UCLES 2005 UNIVERSITY of CAMBRIDGE

[Turn over



Fig. 1 World map

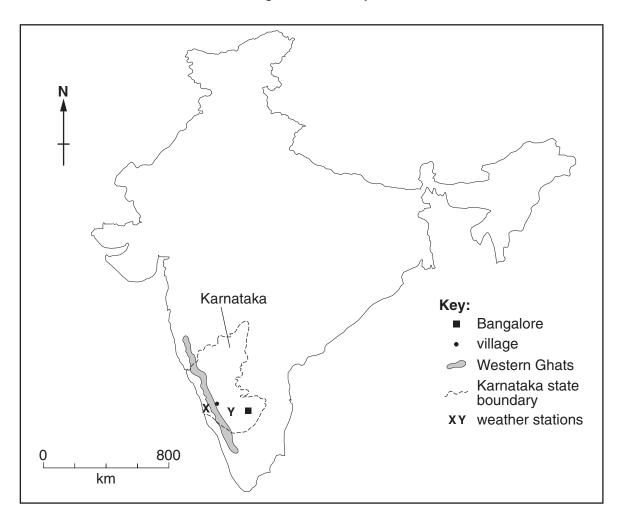


Fig. 2 Map of India

India is the seventh largest country in the world. It is divided into 28 states. The population is employed in traditional village farming, modern industries and support services. The economy has been growing by 6% per year in recent years and poverty has been reduced by 10%.

- Area: 3287500 sq km
- Climate: mainly tropical monsoon
- Population: 1050700000
- Population growth rate: 1.47% per year
- Children born per woman: 2.9
- Languages: Hindi, 14 other official languages, English
- Currency: Rupee 48 rupees = 1 US dollar
- Exports: textiles, gems/jewellery, chemicals, leather goods
- Imports: chemicals, fertilisers
- Agricultural products: rice, wheat, cotton, tea, sugarcane, potatoes, cattle, water buffalo, sheep, goats, poultry
- 1 (a) The climate data for the state of Karnataka, collected at weather stations X and Y, are shown in Fig. 3.

Coastal station						Мо	nth					
X	Jan	Feb	Mar	Apr	Мау	Jun	Jul	Aug	Sep	Oct	Nov	Dec
temperature (°C)	28	28	30	32	33	32	29	29	29	32	32	31
rainfall (mm)	3	4	3	0	18	486	617	340	264	24	13	3

Inland station						Мо	nth					
Y	Jan	Feb	Mar	Apr	May	Jun	Jul	Aug	Sep	Oct	Nov	Dec
temperature (°C)	29	32	36	38	40	35	31	31	31	31	29	28
rainfall (mm)	9	10	13	31	28	112	152	135	165	64	29	8

Fig. 3

(i) Which month was hottest at the coast?

.....[1]

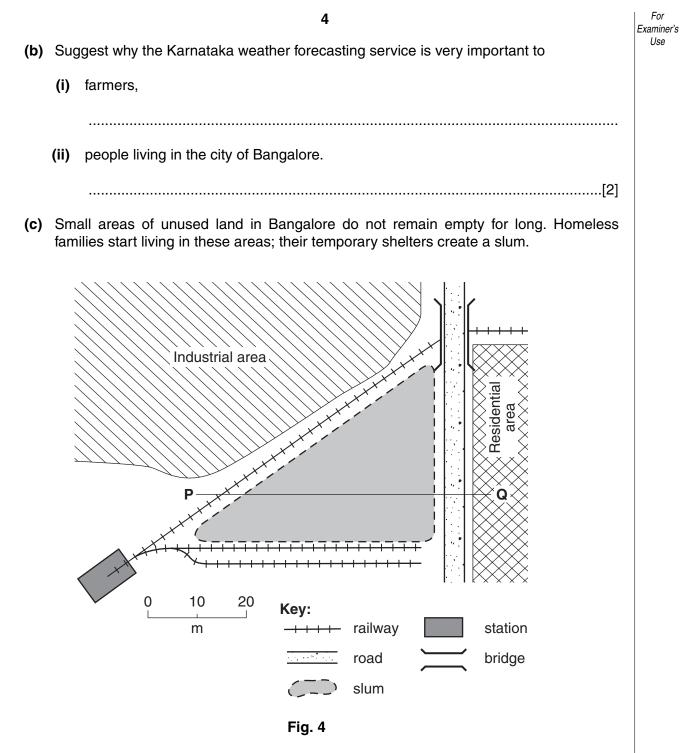
(ii) Complete the table

	Coastal station X	Inland station Y
Driest month		
Wettest month		

[2]

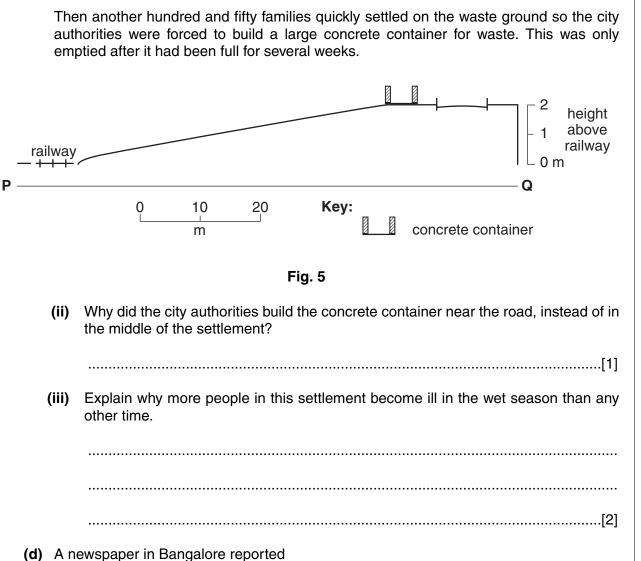
(iii) In which month is the wet season expected to start in the state of Karnataka?

.....[1]



This slum began when ten homeless families started to live on waste ground. They used poles, plastic and cloth to make shelters. These varied in size but an average shelter was 2m x 3m.

(i) Draw on the diagram where you think the first ten families built their shelters. [2]



'Filthy air leaves Bangalore children breathless'

In 2000 one in every two children suffered from breathing problems such as coughing and shortage of breath. In 1980 only 9% of children suffered these problems. Slum dwellers use plastic, oily rags and coal dust as fuel for cooking. About 70% of children from slums have breathing problems, especially girls.

(i) Name **two** gases that could cause breathing problems. State the source of each gas.

Named gas	
Source	
Named gas	
Source	[4]

https://xtremepape.rs/

- (ii) Suggest why girls suffer more breathing problems than boys.
 -[1]
- (iii) Suggest **one** way the civic authorities could help to reduce breathing problems in Bangalore.
 -[1]
- (e) A newspaper in Bangalore reported

'Hundreds of slum dwellers rehoused'

The slum settlement situated near a railway station was moved to new buildings in the city. The Karnataka Slum Clearance Board has built 319 houses and provided solar street lighting and borewells for water supply.

The slum settlement was fifteen years old and had suffered two major fires. The slum dwellers had asked the city authorities to give them a new place to live.

(i) Explain why the slum had a high risk of catching fire.

(ii) Suggest two services, other than street lights and borewells, the slum dwellers would have asked the city authorities to provide.
[2]
(iii) Explain why slum dwellers have more disease problems than people living in better housing conditions.
[2]

2 (a) A local newspaper also had a report about farming activities around Bangalore.

'Farmers have problems with trial of new cotton plants'

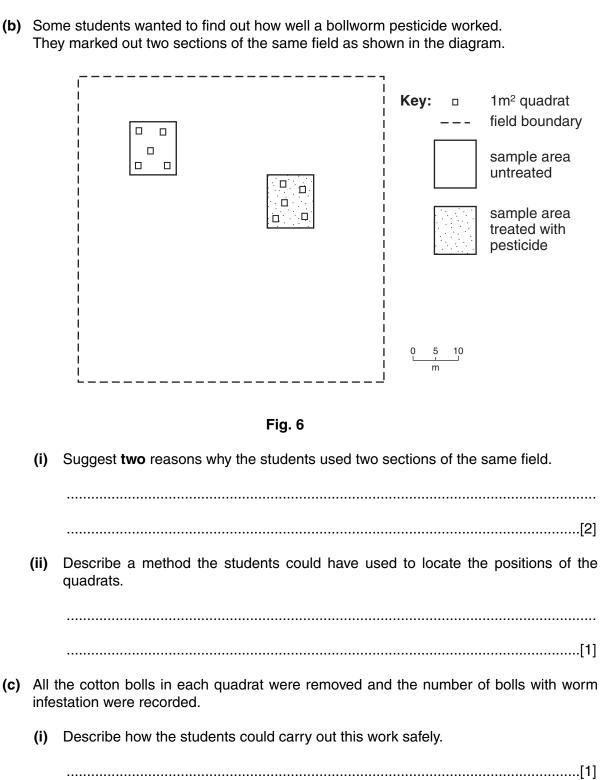
7

Forty four farmers grew genetically modified (GM) cotton. More than half found that the GM cotton

- was attacked by bollworm (boll weevil)
- was expensive pesticides had to be used
- needed spraying with pesticide less often than ordinary cotton
- needed more fertilisers than ordinary cotton
- · had a dull colour so it was worth less
- took longer to pick so labour costs were higher
- seeds cost more than ordinary cotton seeds

Some farmers are asking for compensation for their losses.

(i)	Why do farmers want to grow cotton?
	[1]
(ii)	Which of the farmers' findings suggests GM cotton might be good for environmental management?
	[1]
(iii)	If you were a cotton farmer in Karnataka what would you want to know about a new cotton plant?
	Suggest three features. Explain your answers.
	Feature one
	Explanation
	Feature two
	Explanation
	Feature three
	Explanation
	[4]



For

Examiner's Use

[1]

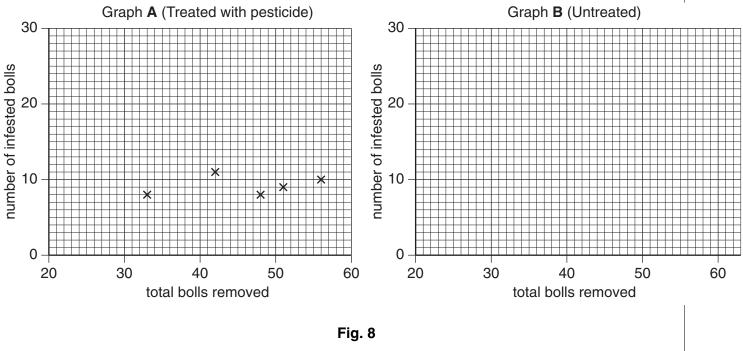
The results of the student's work are shown below.

	Treated wit	h pesticide	Untre	eated
Quadrat	Bolls removed	Bolls infested	Bolls removed	Bolls infested
1	56	10	60	25
2	48	8	55	22
3	51	9	58	18
4	42	11	61	28
5	33	8	46	19
Total			280	112



- (ii) Complete the table.
- (iii) The untreated section had 40% infestation. Calculate the % infestation for the section treated with pesticide.



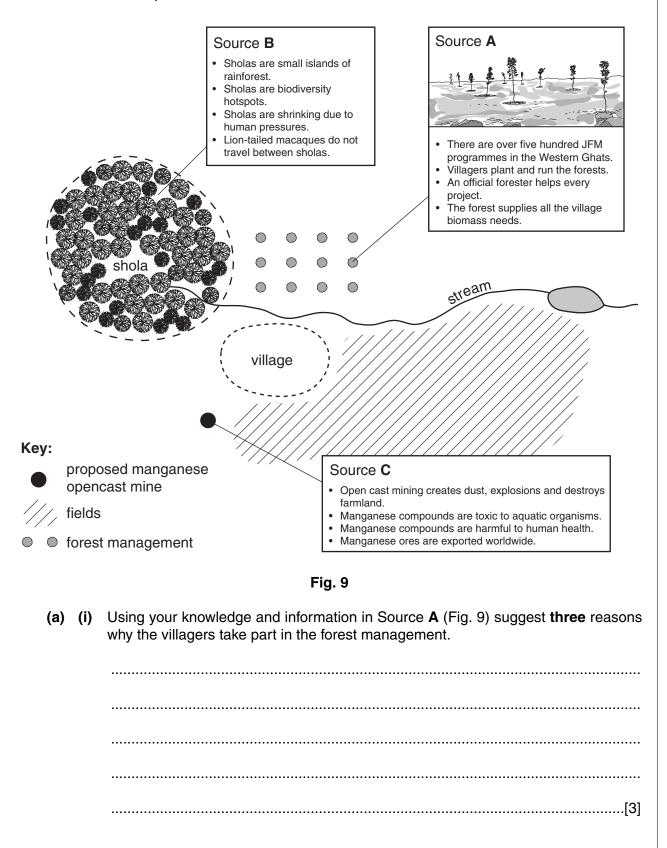


(d) The students only had information from one growing season. They decided to interview farmers using a questionnaire to find out more about growing cotton.

Complete the questionnaire by writing three more questions.

Qı	uestionnaire of Farmers Growing Cotton
1	How many years have you been growing cotton?
	1 year 2 – 4 years 5 – 10 years more than 10 years
2	What area of land do you plant with cotton?
	Less than 0.25 hectare 0.26 – 0.5 hectare
	0.51 – 1.0 hectare more than 1 hectare
3	
4	
5	
	[4]

3 A village 200 km to the west of Bangalore in the Western Ghats uplands has three types of land use around it. The fields are used for crops and animal grazing. One area is now part of a Joint Forestry Management (JFM) programme and a small area of rainforest remains with several endemic endangered species present, including plants of medicinal value and the lion-tailed macaque.



- (ii) In the past the shola has not been used by the village but recently some people have started exploring the shola to see if it would be possible to earn some extra income.
 Suggest one forest product, other than wood, which might earn them money. Explain why collecting this product might not be a sustainable activity.
 -[2]
- (b) The lion-tailed macaque is unique to India and is so rare that it is on the red list of endangered species published by the World Conservation Union (IUCN).

Some villagers think they should not worry about macaques because they are of no value. Other villagers think it will help the village in the future if they try to conserve macaques.

Suggest reasons why people in the village have different points of view.

(i) Macaques are of no value to the village because

	(ii)	Macaques are of value to the village because
		[3]
(c)		ing information from source C (Fig. 9) suggest and explain two reasons why the site
	01 11	e proposed manganese mine will damage
	(i)	living conditions in the village,
	(i)	living conditions in the village,
	(i)	living conditions in the village,

(d) You have been asked to help the village prepare a sustainable development plan so that the expected increase in the village population can be supported.

My plan for sustainable development is

BLANK PAGE

BLANK PAGE

BLANK PAGE

16

Permission to reproduce items where third-party owned material protected by copyright is included has been sought and cleared where possible. Every reasonable effort has been made by the publisher (UCLES) to trace copyright holders, but if any items requiring clearance have unwittingly been included, the publisher will be pleased to make amends at the earliest possible opportunity.

University of Cambridge International Examinations is part of the University of Cambridge Local Examinations Syndicate (UCLES), which is itself a department of the University of Cambridge.